


SMART Moldova

IBM way in a day, Chişinău 13. september 2011



Gregor Lončar, IBM SWG Public Industry CEE gregor.loncar@si.ibm.com

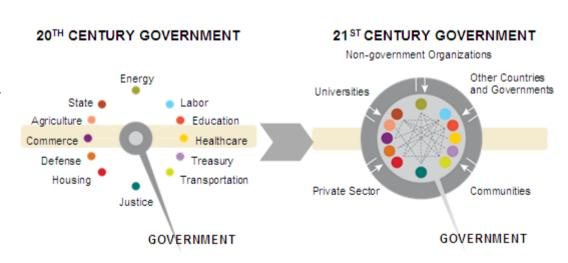


What should today Government solutions address!

What are today real problems Governments are facing?

- Changing demographics
- Accelerating globalization
- Rising environmental concerns
- Evolving societal relationships
- Growing threats to social stability and order
- Expanding impact of technology







What is real situation with Government Solutions Today ?

Siloed, Complex and Unfocused solution & services

- Departments and other branches of local government are disconnected with manual processes
 - Public Services are fragmented and co-ordination and sharing of resources and information inconsistent
- Government mandated change can be costly, and time consuming
 - Inability to offer new services as required
- Focus on service provision
 - Services and applications not designed for citizen needs but based around service provision
- Concerns over value for money and trust
 - Reluctance to spend on enhancing infrastructure and delivering a better service and can lead to damaging failures in security and practices









How to approach for new Government Solutions? Answer: To align Business and IT Objectives

How do I...

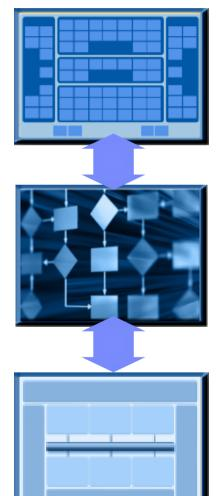
...**speed** the deployment of government/public sector solutions to meet business objectives?

...get the **flexibility** to re-use existing resources and IT systems while enabling new process capabilities?

...ensure there is a **choice** of technologies for Government projects that best support our strategy and deliver a quick ROI? Business Architecture

> Business Processes

Technology Architecture & Infrastructure





Government Organizations Must Innovate and Be Agile To Respond to a World of Constant Change

- Agility deliver rapid and dynamic response capability
- Scalability flexibility in the operational environment
- Interoperability within and across forces, between coalition members
- Resilience improve mobility, autonomy, and robustness







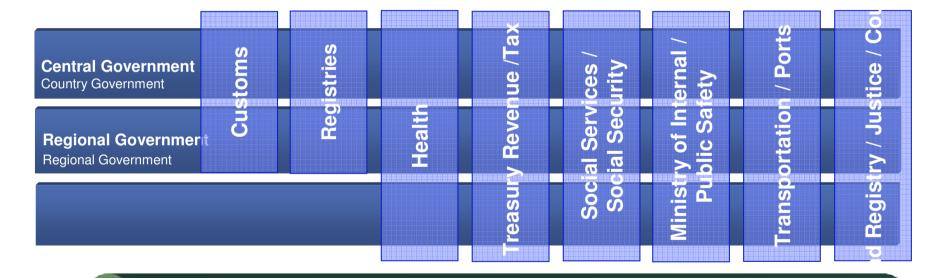




The Levels & Business Segments of Government solutions IBM Industry approach applies at all levels



Citizen Services , EU directives / services



Government Interoperability platform



Government Interoperability platform – IBM Value proposition



Connects disparate even siloed Government systems



Transforms between different data formats (data format interoiperability)



Distributes Business events (new regulation impacting social securit)





Converts between different transport protocols (different systems still exists in Governments)



Matches & routes communications between services

Optimizing Costs

- Integrate new and existing Ministries & Solutions very efficiently and faster
- Improve performance more than 10x, with lower costs
- Achieve full ROI within as few as 6 months



Traditional Custom Builds



VS.



IBM Government Interoperability

Assembly Method: Custom Build Cost: Best Estimate/No Guarantee Payment: Throughout the Build Delivery Risk: Dependent on Skills

Quality: Dependent on skills

Maintenance: Custom

Availability: Check the Project Plan

Pre-Packaged Product
Fixed (and < than sum of parts)
Only when it arrives
Comes "in a box"
Commercial Product
Commercial Product

Today



Government Interoperability platform – What's in the Box?

"The IBM Government Interoperability platforn" is a product that provides:

- A common, re-useable and interoperable Government Interoperability Environment
- Systems integrators and developers a Full Lifecycle Management Platform
- Tooling to build new, or integrate existing, government applications

Platform is virtualized & deploys in 1 day



<u>D1 Platform Run Time</u> Designed for Government Centers



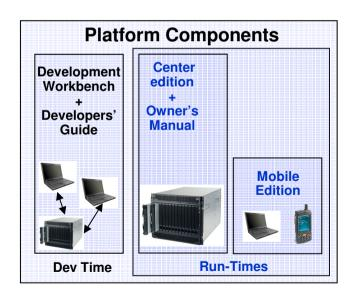
D3 Mobile Run Time

Designed for mobile devices, Laptops and PDAs.



Workbench Dev Time

Full lifecycle build tools deploy to all runtime environments





Product Components Defined

- Media, Scripts and Configuration Instructions for (Center edition), and (Mobile) Run-Times
 - Scripted low touch Installations
 - Well Defined Capabilities

Developers Workbench

- Integrated Architecture, Engineering, Development, Testing platform
- Detailed Examples

Developers Handbook

Best practices and guidance on how to architect, design, develop, and test on the DOP platform

Owners Manual

Enabling the owner to install, operate and maintain the Platform

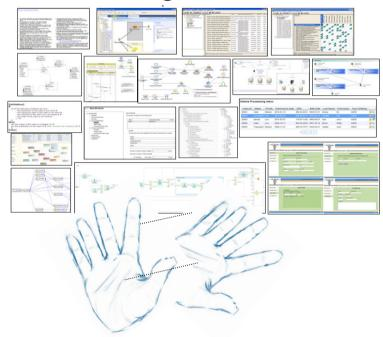
Integrated Support - In-Country Customer Interface

 The Customer Interface Manager/Accelerated Value Leader (AVL) provides on-site support assistance to platform Customers

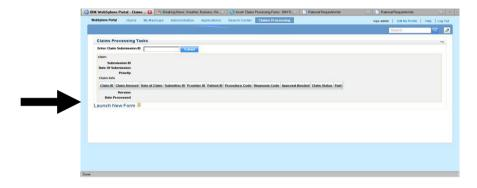


Workbench Value

Turn a variety of tools, diagrams, pictures, hand waving, etc. ...



Into real running code

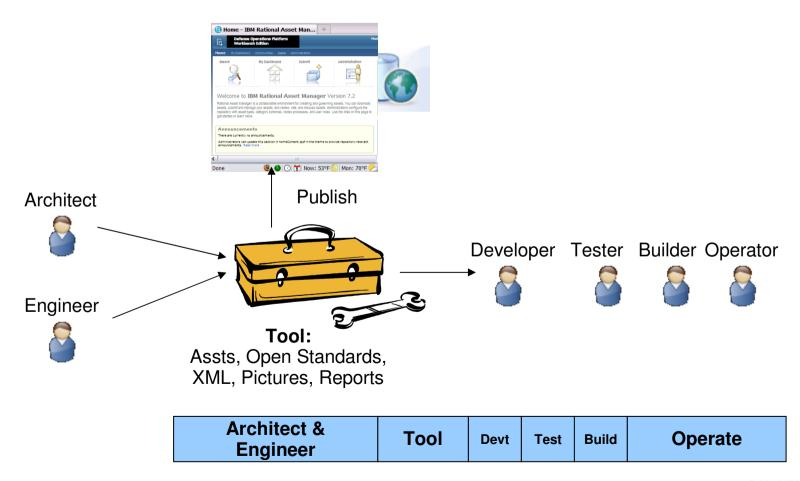


- Cheaper (minimize custom coding)
- •Faster (maximized use of COTS software)
- Effective (the right architectures and code)
- •Efficient (higher quality implementation)
- Smarter (leveraging best practices)
- •Traceability (what requirement does this satisfy)
- •Visibility (how often is this re-used)
- Impact Analysis (what's affected if I change this)



Paradigm Shift – Standardizing Build & Run Time Processes

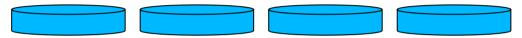
- Tools have interfaces for architects & engineers who design assets. Open standard models in XML are hidden. Tools generate code and binaries from XML. Defects are either in design or tool.
- Development, Testing and Build are radically shortened,





Component Details – Platform Build Packages

A Set of Media, Scripts and Detailed Configuration Instructions will be provided for each of the Government Platform 1.0 Editions. Each of these packages are configuration managed and have been pre-tested.



■ The customer/integrator will kick-off the build/installation on the hardware platform of their choice (must be running VMWare), and using a customer supplied Red Hat 5.4 license, supply the requisite information (IP addresses, host names, domain names etc), and the installation will proceed with low touch to provide a build that conforms to the customer's networking environment

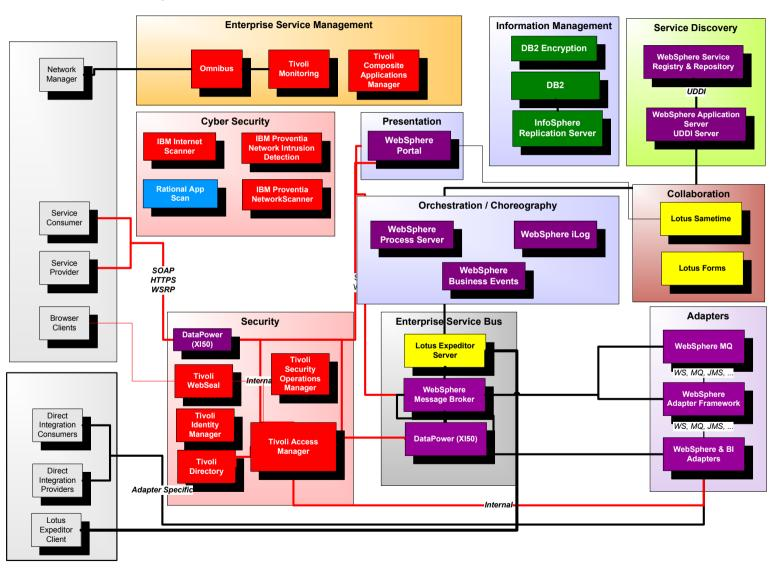


- This build process will enable the customer/integrator to
 - Supply their own IP address/hostnames (frequently classified information)
 - Build at a schedule that suits them / ie. They can pre-build and put on the shelf
 - Leverage only the capabilities they want to use
 - Establish National Skills

VMWare Images Available Via Services Engagement

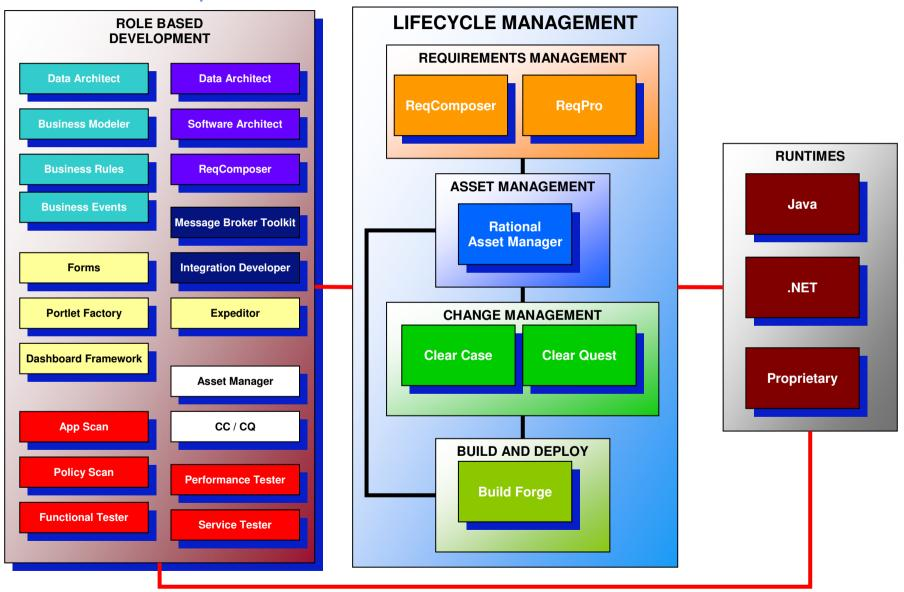


Center Edition Capabilities





Workbench Capabilities

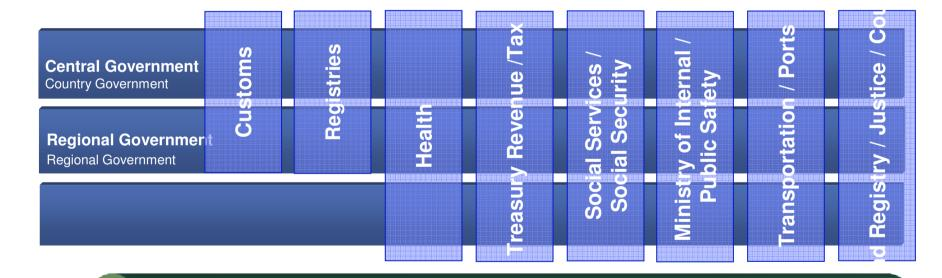




The Levels & Business Segments of Government solutions IBM Industry approach applies at all levels



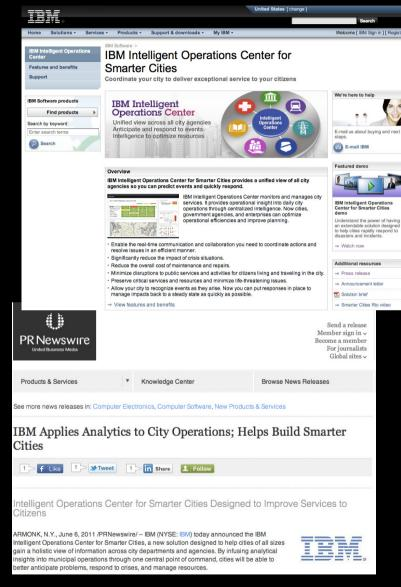
Citizen Services , EU directives / services

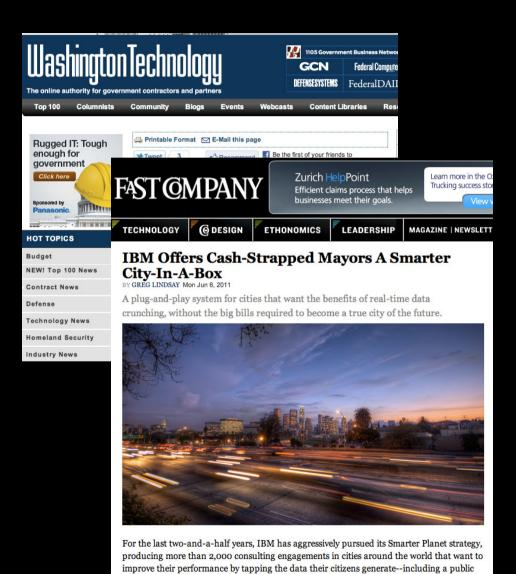


Government Interoperability platform



The Intelligent Operations Center Announcement June 6, 2011





© 2011 IBM Corporation



IBM Intelligent Operation Center (IOC) V 1.0

Interconnecting physical systems and people through information and communications technology enables economic development for safe, efficient, sustainable cities

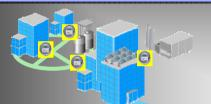
Smarter Buildings

- Schools, Hospitals, Homes, Office & Plants
- Energy, water, waste, emissions management



- Emergency response and communications
- Digital video surveillance, crime analytics









- **Smarter Water Management**
- Water infrastructure management
- Resource planning optimization



Smarter Government Services

- Social services, citizen and business interaction
- Case mgmt, visit optimization





Smarter Regions – Operations Center

- Improved services, operations, safety, sustainability
 - Incident Mgmt, Domain Correlation
 - Emergency Response, Citizen Dashboards



Smarter Transportation

- Transport Information Management, Road User
- Congestion pricing, Integrated Fare Management

Smarter Energy Management

- Renewable Energy
- Intelligent Utility Network Communications & Security







Intelligent Operations Center for Smarter Regions – Product Overview

Description:

- Provides a domain services request management system with Executive, domain Operations, and Agency dashboards that include domain KPI reports with trends and analysis of event and domain data.
- Centralized environment for planning, organizing, monitoring and sharing information continuously in response to changing conditions.
- Allows for drill down capabilities on details of service requests, team members and assets assigned and status – which is also available in a geospatial context for situational awareness.
- Provides for integrated collaboration within the views and as an element on the dashboard.
- Event and directive management is achieved through integrated incident management, reporting and collaboration & communication.

Customer pain addressed:

- Domain leaders today manage incidents and view KPIs / reports through disparate systems
- Lack of domain to domain coordination and collaboration in the planning and execution of events

Solution software key components:

- 1. Incident Reporting & Tracking
- 2. Situation Awareness & Reporting
- 3. Real Time Collaboration
- 4. Work Flows Management
- 5. Cloud Enabled



Intelligent Operations Center for Smarter Regions

19 © 2011 IBM Corporation

The Intelligent Regions Solution Domains



Operations

City-wide Dashboard
Geo spatial mapping
Data modeling &
integration
Cross-Agency Collaboration
Situational Awareness
Domain Analytics
Event & KPI Management
Incident Management
Consequence Management

Predictive Systems

Modeling & Simulation

City Archives

Transportation

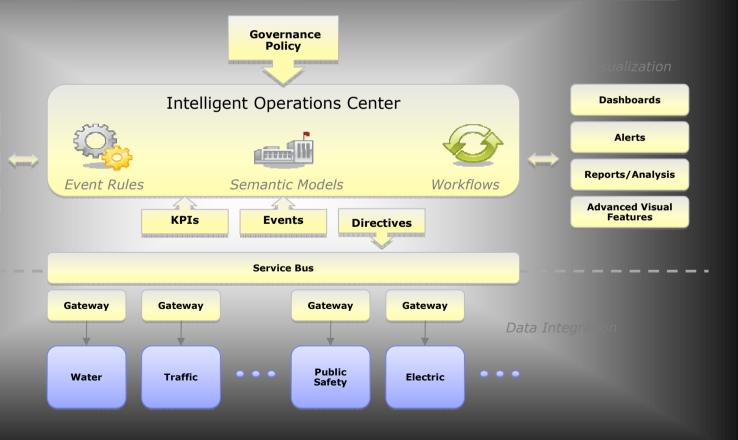
Data Integration
Traffic Prediction
Route optimization
Bus Arrival Prediction
Planning and Simulation
Road User Charging
Asset Management
Integrated Fare Mgmt
Multi-modal Mgmt
Revenue Management
Fleet Optimization

Public Safety

Video Surveillance
Crime Information
Predictive Policing
Dispatch
Cyber Security
Fusion Centers
Border Security
Communications
Emergency Response
Non-Emergency Response

Water

Work order optimization
Usage Analytics
Predictive Maintenance
Leak Detection
Flood Management
Smart Metering
Water Quality Mgmt
SCADA Security
Storm water Mgmt
Wastewater Mgmt
Asset Management



Interraces

Domain Specif Interfaces



IOC Capabilities



Trigger Workflows

Commissional Commission Commissio

Realtime Collaboration Mails, Instant Messaging



Geo Context Information



Event correlation detection



Incident Reporting & Tracking



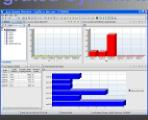
Roles & Permissions



IBM Intelligent Operations Center



Integrated System Monitoring



Click to



Progress Reporting

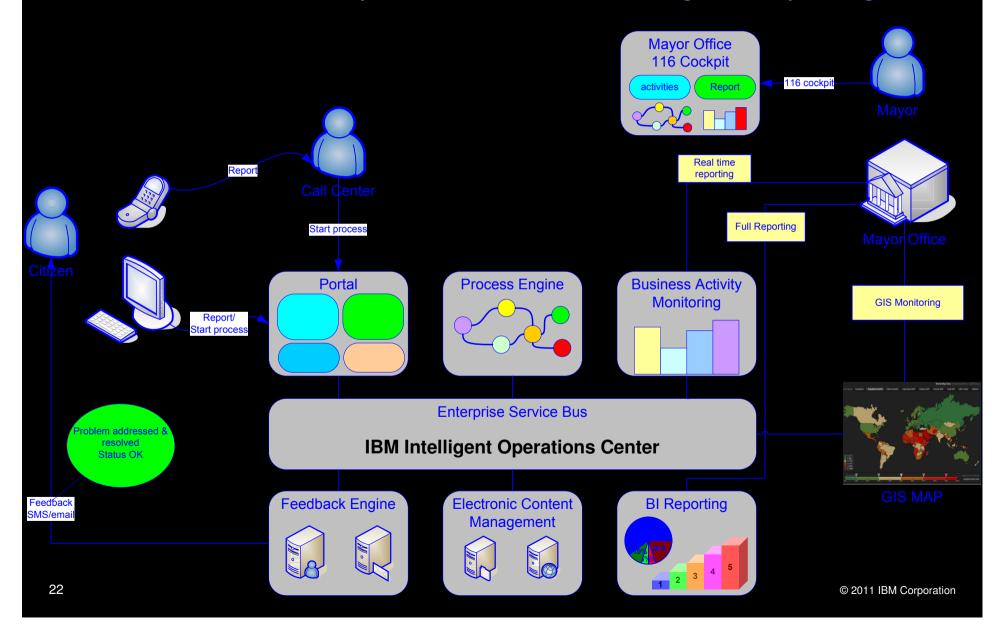


Data Export





Case scenario – citizen portal for incident tracking and reporting





IBM Intelligent Transportation V 1.0

Key Value:

Traffic analysis capability to allow for better management of traffic, improvement of commuter experience, reduction of pollution and improve the ability for emergency responders and public safety officials to act quickly

Ability to aggregate information across multiple intra-city geographies/locales as well as information from a diverse set of data input source types and vendors

A data source agnostic , standard information model on top of which vertical value applications can be created with ease and with ability to scale

Ability to access historical and real-time information about all traffic performance, conditions, configurations and incidents

Customer Pain Addressed:

Existing traffic data systems, ATMS and TMC applications each cover limited intra-city geographic/locale scope

Integrations between traffic data systems, ATMS and TMC applications that function across the same city are either non-existent or limited

There is a diversity of traffic data systems in terms of types, vendors and data abstraction levels which is posing a great challenge to the creation of vertical traffic applications traffic flow optimization, improving commuter experience, pollution reduction & emergency response

There is no way to have city-wide visibility for traffic performance, conditions, configurations and incidents


Solution Software key components:

Standards based integration data capture systems

Traffic data model and repository

High-performance access to data for visibility, advanced analytics in built & add-on functionality

Cloud Enabled





Intelligent Water Management

Description:

Use EAM data to set up manual or automated scheduling of work crews to optimize maintenance and repair schedules based on type of work order, location, crew skills and equipment needed.

Display work orders by type (priority, season, failure code etc.) and visualize results on interactive map

Ability to use inputs of route, time period, crews and work order data to manually or automatically create optimal route for crews that minimizes travel costs and time

Ability to automatically leverage data on work orders to prioritize work and create optimal work schedule for work crews

Customer pain addressed:

Inefficient and uncoordinated work crew utilization and high operational expense

Poor prioritization of work order servicing leading to customer dissatisfaction

High backlog of work orders leading to delay in service and lowering quality of service

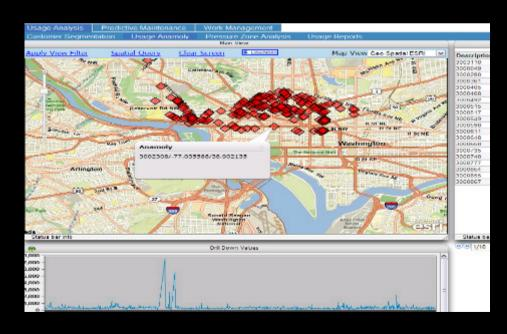
Solution software key components:

Advanced analytics and optimization algorithms

Visualization of data on GIS system

Generate and export reports and graphs

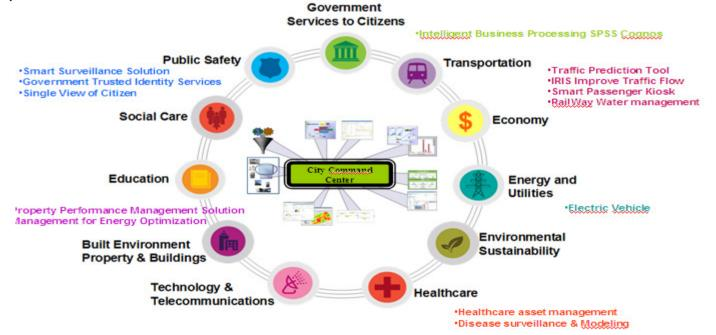
Cloud Enabled





What can IBM offer to Country Government as starting point?

- Think about visiting IBM Government Solutions Excellence Centre in La Gaude (Nice – France)
- Few day workshop where Government officials are briefed with latest technology and solutions that IBM is developing for Governments
- As an outcome a Government BluePrint could be produced which could be used as a roadmap of activities to establish felxible Government community





IBM is a Leading Government Solutions Provider

- Leader in Leveraging SOA and Information Management to Transform Government Organizations
- Global Delivery Capabilities
- Long Term Commitment to Industry Standards
- Strong Business Partner Network
- Industry Leading Software and Hardware
- Dedicated IBM Technology Research Professionals





