





People matter, results count.

Introductions



Sri
Kanthadai
Head – Data Management
srikant.kanthadai@capgemini.com

Capgemini UK plc



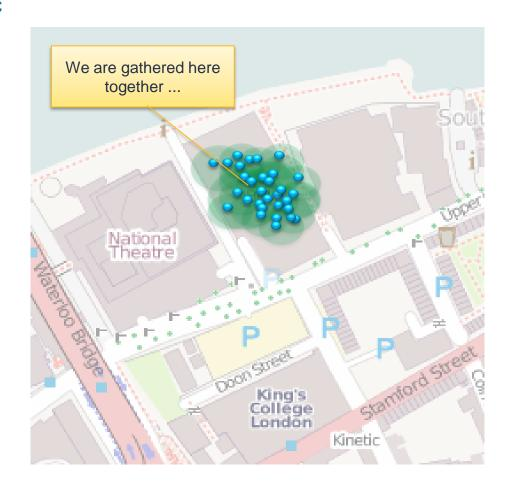
Andrew
Morgan
Technical Strategy Consultant
andrew.j.morgan@capgemini.com

Capgemini UK plc



Agenda

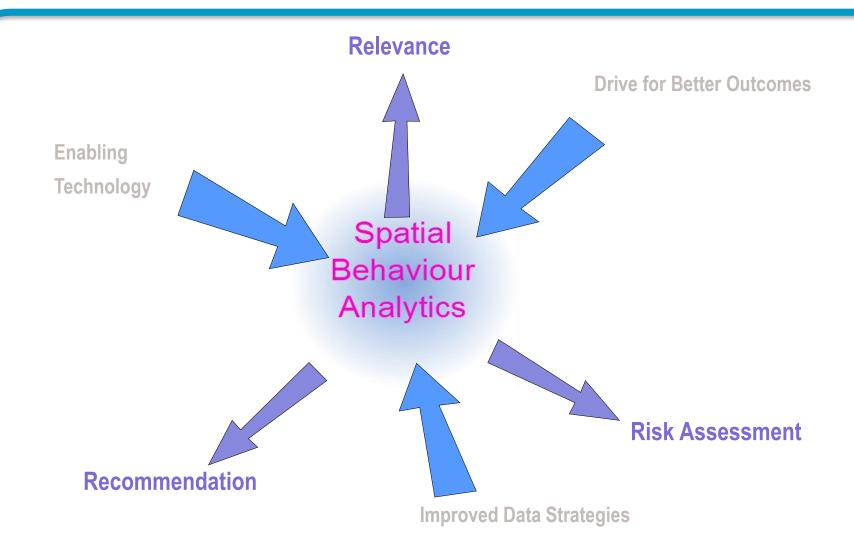
- > The 3 R's Reading, wRiting & aRithmetic
- Behaviors In Places
- Relevance: Place As Campaign
- Recommendations: Habits as heat maps
- Risk: Risk exposure as route history
- The Big Idea: Spatial Behaviour
- Spatial Behavioral Analytics as a Service
- The Platform
- Discovering Insights, Delivering Outcomes
- Capgemini Business Information Management
- Intelligent Marketing







The 3 Rs – Reading, wRiting & aRithmetic







Behaviours in Places

Where you interact and transact isn't random, it's the result of choices in places.

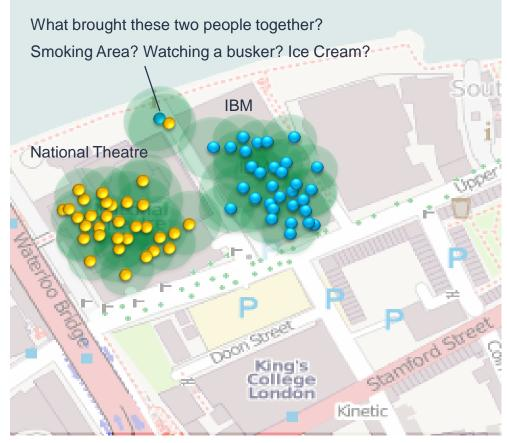


clustered by common behaviours



common behaviours in places

Place and behaviour are linked.



Spatial Behaviour - Common Behaviours in Places





Relevance: Place as Campaign

Place-as-campaign

More relevant marketing campaigns can be defined at Places.

As customers are identified in a place, we make them a targeted offer.

These ideas aren't new, above the line marketing has always been focussed on advertising media placement.

"Place Specific" Campaigns



It's not new to target campaigns on specific places





Relevance: Place as Campaign

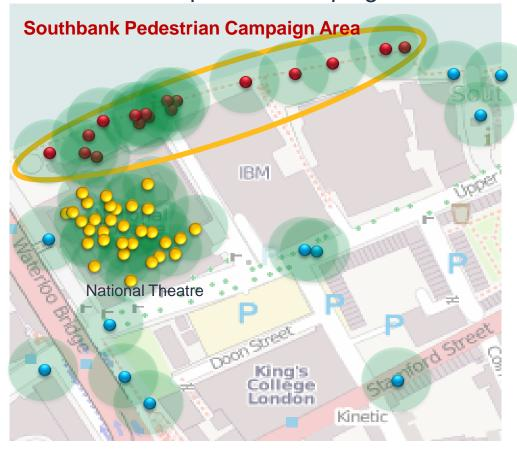
Place-as-campaign

More relevant marketing campaigns can be defined at Places.

Tailoring Offers to people in places, allows us to focus on experience, and improve relevance.

For example, as you enter into the "campaign boundary" your inclusion in the campaign is Activated, and an offer, an alert, or a notification is sent.

"Place Specific" Campaigns



National Theatre - "Southbank Pedestrian Offer"





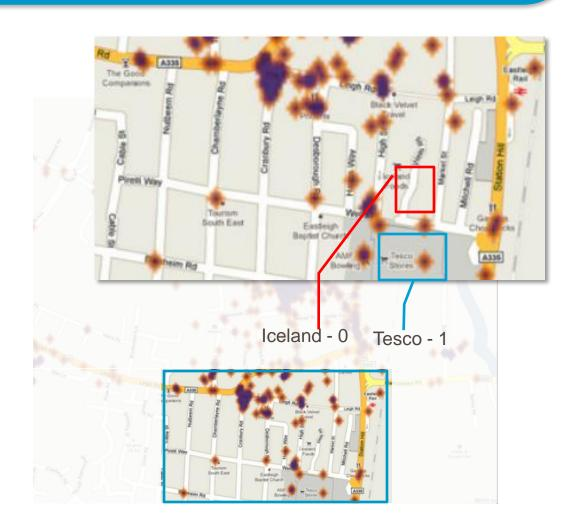
Recommendation: Habits as Heat-maps

Habits-as-Heat-maps

Recommendations
can be tailored to a customer's
habits, revealed by the heat-maps
of their locations over time: Their
"Visited Place Profiles"

Here, an IBM employee, Dale Lane, used Google latitude to publish online his own personal travel heat map.

How might we tailor/ improve recommendations we make?







Risk: Routes through Risk

As people move through heatmaps of "risk" we can tally up their exposure to tailor policies to them.

If motorways had a different car accident risk profile than other roads, how does this map record their exposure to risk, and how the policy might be priced?

We can also specify policy boundaries and alert them as they move "out of coverage" and offer to "top them up"



Routes as movement through risk heat maps





The Big Idea: Spatial Behaviour

We think knowing where customers interact & transact can improve:

- Relevance
- Recommendation
- Risk Assessment

Place and behaviour are linked.



Spatial Behaviour - Behaviours in Places





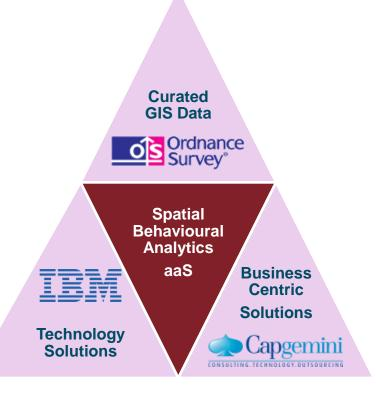
Spatial Behavioral Analytics – as a Service

➤ "Spatial Data Science" on a "living atlas"

We believe that "where customers transact/interact" affects our clients ability to improve their:

- ✓ Relevance
- ✓ Recommendations
- ✓ Risk Assessments
- The intersection of technology, spatial data competency, and experience in business centric solutions, enables us to create a platform to delivery

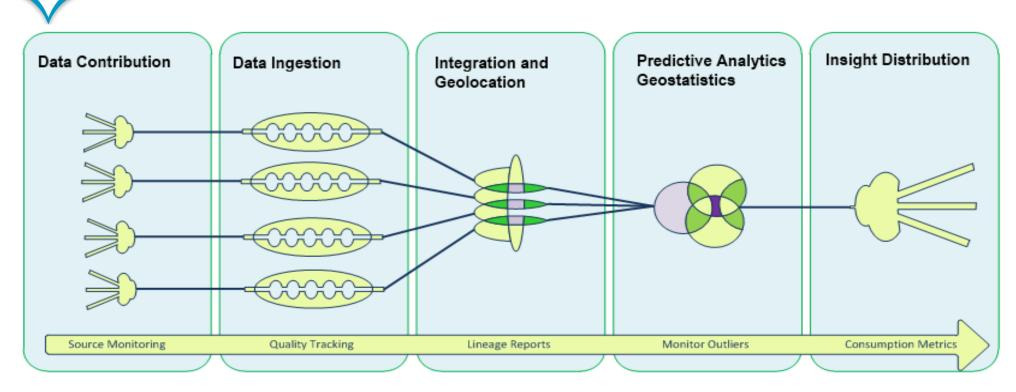
"Spatial Behavioural Analytics aas"







The Platform



- > Clients on the platform buy analytics results, with/ without mapping context
- ▶ Data providers are granular apps on the IPAD?
- > Data Providers are Enterprises passing along change data capture about Customers
- Reference Data Providers provide shared information models, and reference sets that give context especially with respect to spatial data.
- > The platform has underlying functionality to control it's shared use: Monitoring, Quality, Consumption monitoring, Data Access Controls.





Discovering Insights, Delivering Outcomes

Value:

- ✓ Provides analytics about "situated behaviours" within a "living atlas" having dynamic context
- ✓ Improves generalist AaaS platforms available today because:
- ✓ Caters to analysis about individuals, and their located and situated behaviours, against a backdrop of accurate curated spatial context.

Traditional areas of Geostatistics:

- ✓ Retail Gravity Models, Transportation Planning Models
- ✓ Route Planning, Static Insurance Risk Models, Environmental Modelling

New frontiers of Spatial Data Science:

Analytics about individuals within context, location, situation, against dynamic populations

- √ How/When do we recommend things, as the customer is moving around?
- ✓ When a customer searches, location affects relevance
- ✓ A customer's routine journeys, in space, bound the probable risks they are exposed to.

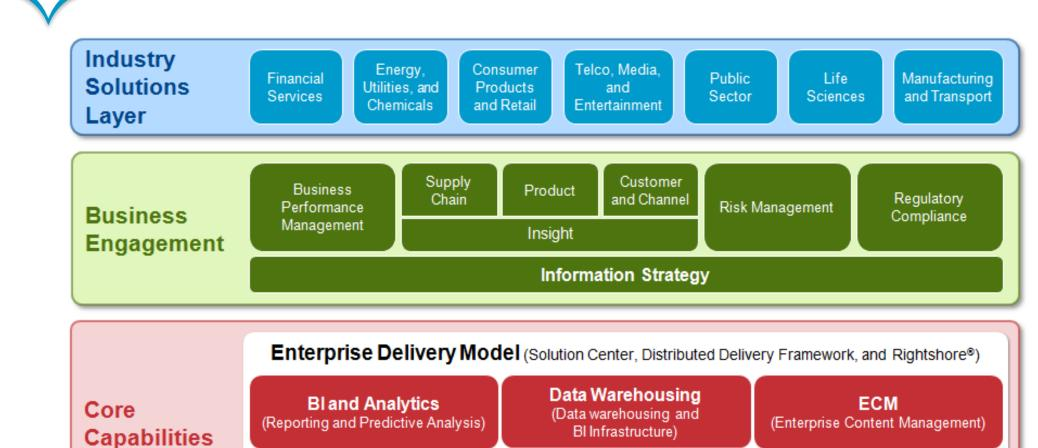
Powerful insights on individuals too, not just clusters







Capgemini – Business Information Management



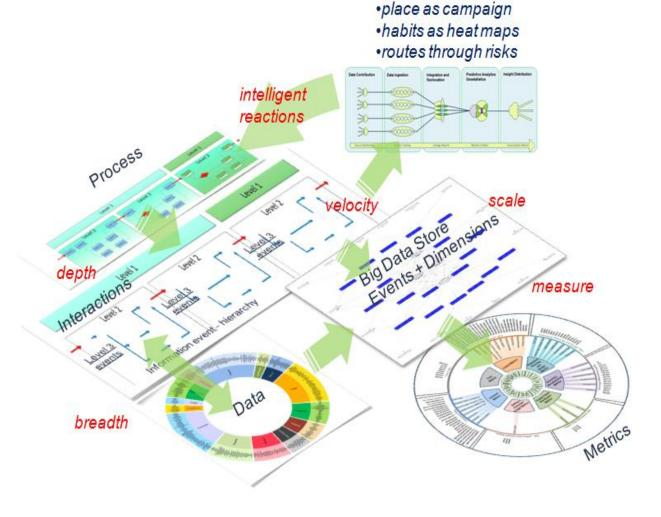




Data Management
(Data Migration, Data Quality, Master Data Management)

Intelligent Marketing

Marketing
Strategies - using
the platform with
your big data
helps you to improve
your relevance,
recommendations,
and risk strategies in
real-time.









People matter, results count.

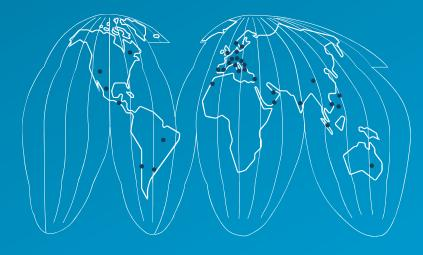


About Capgemini

With more than 120,000 people in 40 countries, Capgemini is one of the world's foremost providers of consulting, technology and outsourcing services. The Group reported 2011 global revenues of EUR 9.7 billion.

Together with its clients, Cappemini creates and delivers business and technology solutions that fit their needs and drive the results they want. A deeply multicultural organization, Capgemini has developed its own way of working, the Collaborative Business ExperienceTM, and draws on Rightshore[®], its worldwide delivery model.

Rightshore® is a trademark belonging to Capgemini



www.capgemini.com











<TITLE>

- **≻Level 1**
 - Level 2
 - -Level 3
 - Level 4



